



Table of Contents

2022 National Retriever Championship

Thank You to Our Sponsors	.2
Training Property Guidelines	.∠
West Kentucky Wildlife Management Area Properties – TRIAL Sites	
#1 – 5 Fingers Pond	.6
#2 - 5 Points Field	3.
#3 - Teal Pond	. C
#4 - Turkey Pond	C
#5 – CP9 Field1	1
#6 – Siren Field	2
#7 - Horseshoe Field1	3
#8 – Big Powerlines	6
#9 – Qualifying Field	7
#10 - Moonlight Hill Field1	8
West Kentucky Wildlife Management Area Properties – TRAINING Sites	
#11 – Shop Field	20
#12 - Kiddie Pool Field	<u>?</u> 1
#13 - Handicap Pond	22
#14 – Coon Club Pond2	23
#15 – Tract 6 Cornfield	2
Private Property – TRAINING Site	
#16 – Patterson Farm) [
Notes	26

Training Property Guidelines

The Kentucky Department of Fish and Wildlife Resources welcomes all competitors and workers to the West Kentucky Wildlife Management Area for the 2022 National Retriever Championship! This WMA provides almost 6,500 acres of mixed habitat and water managed for hunting, fishing, and performance dog training and testing.

Please keep in mind that the WMA is a multipurpose, public recreation area, and as such, will be in use by fishermen, small game hunters, and archery deer hunters during the event. Below are some guidelines for use of the WMA during the event:

- Dog training and events are supported solely on this WMA by the sale of hunting and fishing licenses sold in the state of Kentucky. Please keep that in mid when encountering other recreational users during this event.
- Street legal vehicles should be kept on gravel or hard surfaced roads at both training and test sites unless otherwise instructed by the Traffic Committee.
- Training sites may be accessed by using ATV's and UTV's off of maintained roads. ATV's and UTV's may be driven on gravel WMA roads, but should not be driven on numbered state highways or Boldry School Road.
- Do not enter areas marked as "CLOSED" unless expressly authorized by Trial Officials or WMA staff.
- NRC Participants should be aware that Kentucky's statewide rifle deer season opens on November 12. While this is not open on the WMA, please be aware that most neighboring properties WILL be hunted, and consider this while traveling and airing dogs.

* **SPECIAL NOTE:** Western Kentucky has experienced historic drought since July. While water bodies on test sites are in excellent condition, ponds within designated training sites are extremely low and should not be used. Additionally, please consider your surroundings if "cooking out" during the event or if you're a smoker.

All our best wishes to the dogs that have earned the privilege of competing at the

2022 **National Championship!**



from your friends at Purina -The Official Dog Food of the 2022 National Open



www.proplansport.com

Trademarks owned by Société des Produits Nestlé S.A., Vevey, Switzerland

5 Fingers Pond

Ownership: KDFWR

Property Description: Land

and Water Site

Acreage: 35

Directions from WMA HQ: East On Ky 358 For 0.5 Mi, North On Boldry School Rd

For 1.3 Mi







5 Points Field

Ownership: KDFWR

Property Description: Land Only

Acreage: 15

Directions from WMA HQ: West on KY 358 for 1.4 mi, South on KY 1321 for 2.0

mi, East on HC Pond Rd for 0.7 mi





Teal Pond

Ownership: KDFWR

Property Description: Land and

Water Site

Acreage: 21

Directions from WMA HQ: East on KY 358 for 0.5 mi, North on Boldry School Road for 0.9 mi, site is on the

right





Turkey Pond

Ownership: KDFWR

Property Description: Land

and Water Site

Acreage: 16

Directions from WMA HQ: East on KY 358 for 0.8 mi, North on CP9 Road for 1.5 mi, Site is on the right





CP9 Field

Ownership: KDFWR

Property Description: Land site

with 2 small wetlands

Acreage: 18

Directions from WMA HQ: KY 358 East for 0.8 mi, North on CP9 Road for 0.3 mi, Site is on the left





Siren Field

Ownership: KDFWR

Property Description: Land Site

Acreage: 50

Directions from WMA HQ: West on WMA gravel road for 0.6 mi, turn West and

site is on both sides of the road







Horseshoe Field

Ownership: KDFWR

Property Description: Land Site

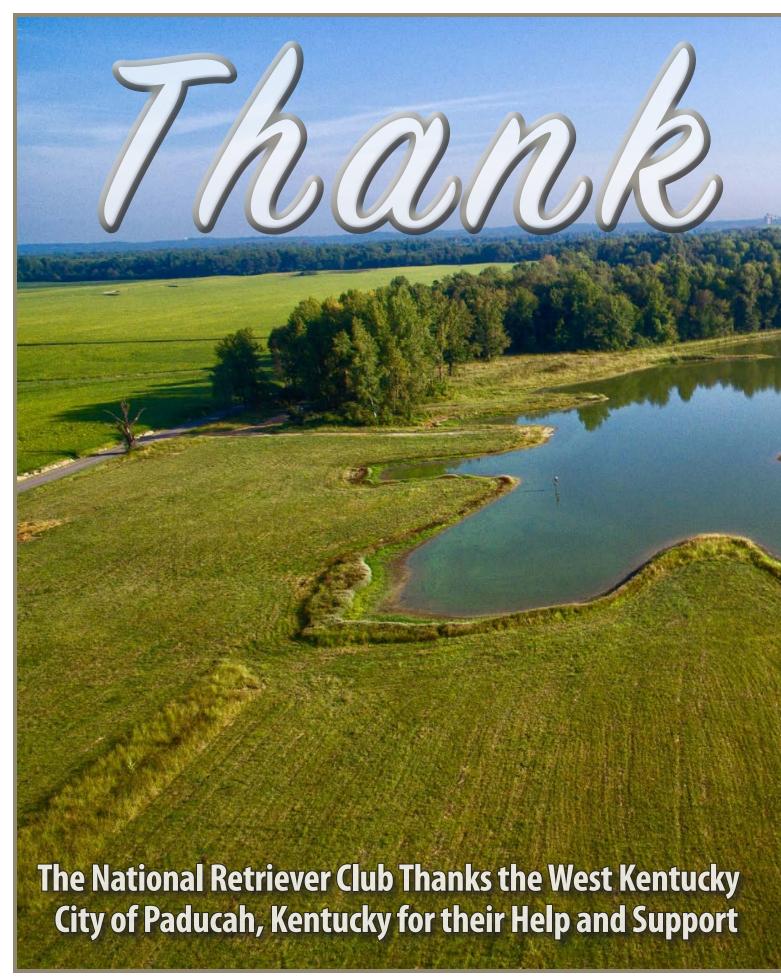
Acreage: 20

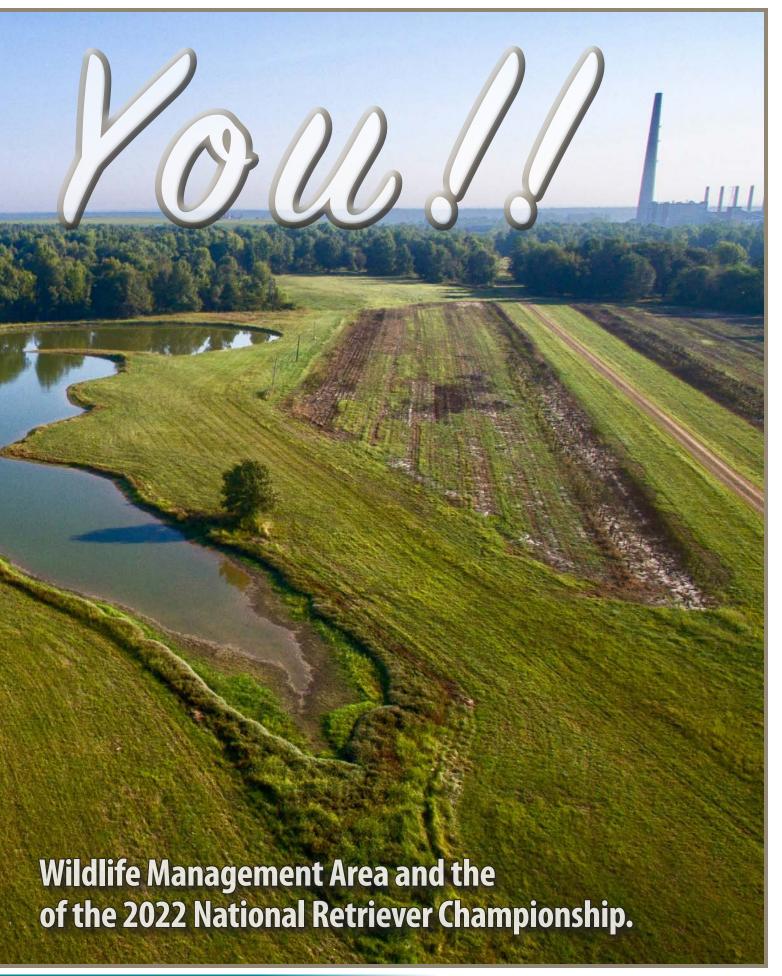
Directions from WMA HQ: West on KY 358 for 1.4 mi, South on KY 1321 for 1.0 mi, East on Bobo Road for 0.6 mi,

site is directly ahead at the "T"









Big Powerlines

Ownership: KDFWR

Property Description: Land Site with 2 small ponds

Acreage: 18

Directions from WMA HQ: West on KY 358 for 1.4 mi, South on KY 1321 for 1.7 mi to West Boone Road, East for 0.35 mi, site is on the right





Qualifying Field

Ownership: KDFWR

Property Description: Land Site with 1 Small Pond

Acreage: 17

Directions from WMA HQ: West on KY 358 for 1.4 mi, South on KY 1321 for 1.7 mi, East on **West Boone Road for** 0.15 mi, site is on the right





Moonlight Hill Field

Ownership: KDFWR

Property Description: Land Site

Acreage: 25

Directions from WMA HQ: West on KY 358 for 1.4 mi, South on KY 1321 for 2.0 mi, East on HC Pond Road for 0.6 mi, at 5 Points junction take the most southerly road for 0.9 mi, East on South Acid Road for 0.6 mi, site is on the left





O'CHARLEY'S

RESTAURANT & BAR

Visit and enjoy 20% off when you mention this coupon from the training grounds guide.

We also have the best Happy Hour from 3-7pm daily.

Offer good from 11/10/2022 - 11/20/2022

Don't forget, we are the host of the 2022 NRC Winner's party!!!

3916 HINKLEVILLE ROAD, PADUCAH, KY 42001

Shop Field

Ownership: KDFWR

Property Description: Land Site

Acreage: 13

Directions from WMA HQ: East on KY 358 for 0.1 mi, North on gravel WMA road

for 0.2 mi





Kiddie Pool Field

Ownership: KDFWR

Property Description: Land Site

Acreage: 16

Directions from WMA HQ: East on KY 358 for 0.9 mi, North on Landfill Road for

0.8 mi, Site is on the right





Handicap Pond

Ownership: KDFWR

Property Description: Land and Water Site

Acreage: 20

Directions from WMA HQ: West on KY 358 for 1.4 mi, South on KY 1321 for 2.0

mi, East on HC Pond Rd for 0.5 mi



Coon Club Pond

Ownership KDFWR

Property Description: Land and Water Site

Acreage: 20

Directions from WMA HQ: (to pond) East on KY 358 for 0.5 mi, North on Boldry School Road for 0.75 mi, Pond is on right behind Coon Club Bunker; (to field) East on KY 358 for 0.8 mi, North on CP9 Road for 0.7 mi, Site is on the left





Tract 6 Cornfield

Ownership: KDFWR

Property Description: Land Site

Acreage: 30

Directions from WMA HQ: East on KY 358 for 0.5 mi, North on Boldry School Road for 2.6 mi, Site is on the right.





Patterson Farm

Ownership: Linda and Mitch Patterson

Property Description: Land Site


Acreage: 85

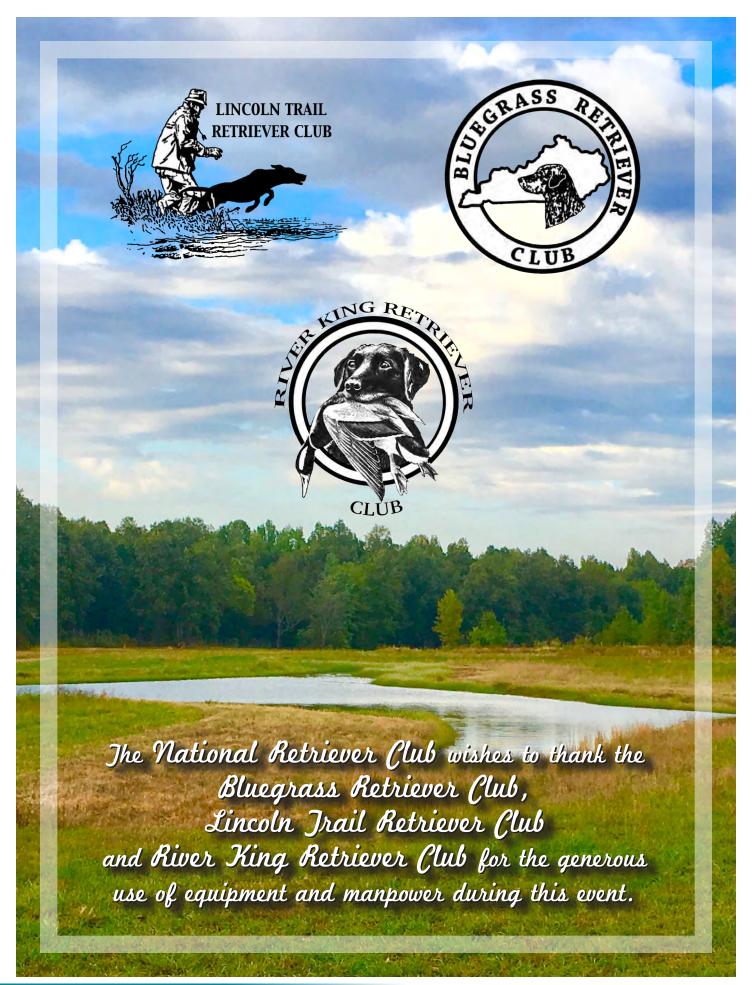
Property Address: 4935 Moscow Road, Dongola, IL 62926





NOTES







Thank you!

... for the generous donations you have made on EntryExpress.net to the AKC Canine Health Foundation.

Together, to date we have collectively raised **over \$86,700!** These funds are going directly to the AKC Canine Health Foundation.

> We sincerely thank you all for your generosity ... Let's keep that spirit alive!

For More Information or to donate directly, please visit: www.akcchf.org

When you check out on EntryExpress.net you have the opportunity to:

Donate \$1, \$5 or \$10 to the AKC Canine Health Foundation

EntryExpress, retrievernews

