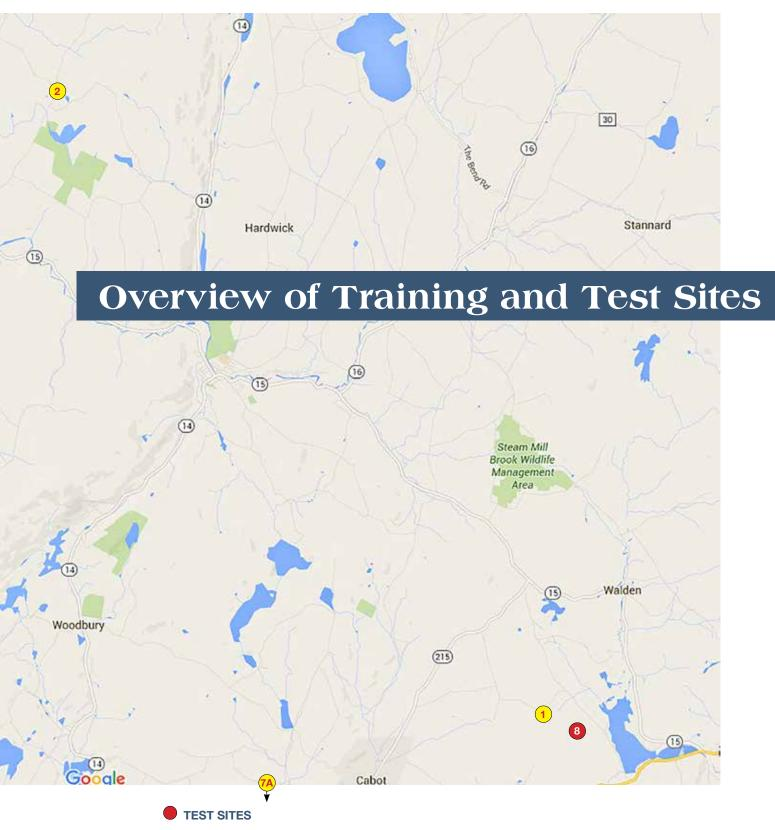


• HEADQUARTERS: Town & Country Resort

#### **TRAINING SITES**

1.	Impey Pond Training Site	30
2.	Ricciardello's Stickpond Training Site	31
3.	Russell's Field & Ponds Training Site	32
4.	Simonds' Outback Training Site	33
5.	Simonds' Sunnyside Training Site	34
6.	Tim Martin Hayfield Training Site	35
7.	Vista Meadows / Miller Hayfield Training Site	36
7A.	Under Orion Training Site	37



8.	Jones & Leinoff Test Site	38
9.	LeRiche Test Site	39
10.	Plante Farm Test Site	40
11.	Simonds' Neuland Road Test Site	41
12.	Simonds' Elmore Pond & Field Test Site	42
13.	Simonds' Bliss Hill Road Test Sites	43
14.	Kent Sweezey Test Sites	44

# **Impey Pond Training Site**

GPS: 44°25'5.52"N/ 72°15'1.94"W

#### 2626 Cabot Plains Road, Cabot

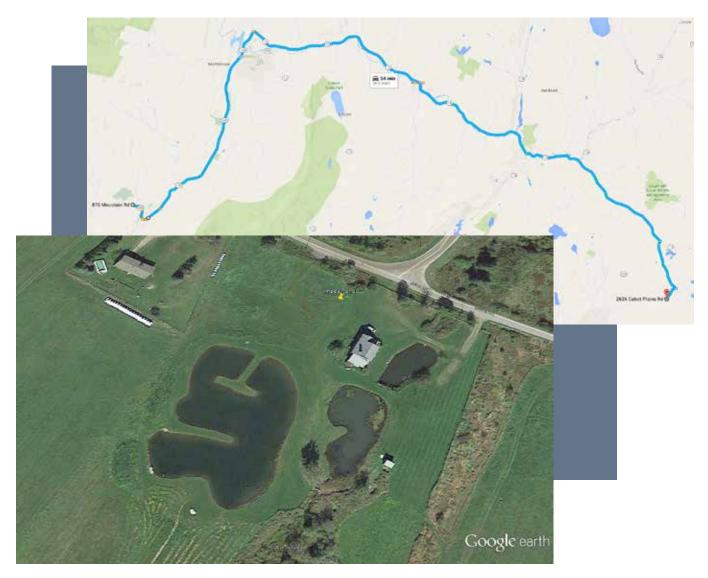
Field & ponds

Description: Directions:

Turn left out of headquarters hotel on VT-108 South toward Stowe. After .9 mile turn left onto VT-100 North for 9.7 miles. At the traffic circle, take the 1st exit onto VT 15E for 14.0 miles. Turn left to stay on VT-15E for 7.3 miles. Turn right onto VT-215S for .2 miles bearing left onto Bricketts Crossing for 2.0 miles. Turn right onto Cabot Plains Road for .6 miles. Turn right and then take an immediate left to enter the property.

Keep inside posted boundary of this pond and small field which will be clearly marked.

Time from HQ: 53 minutes

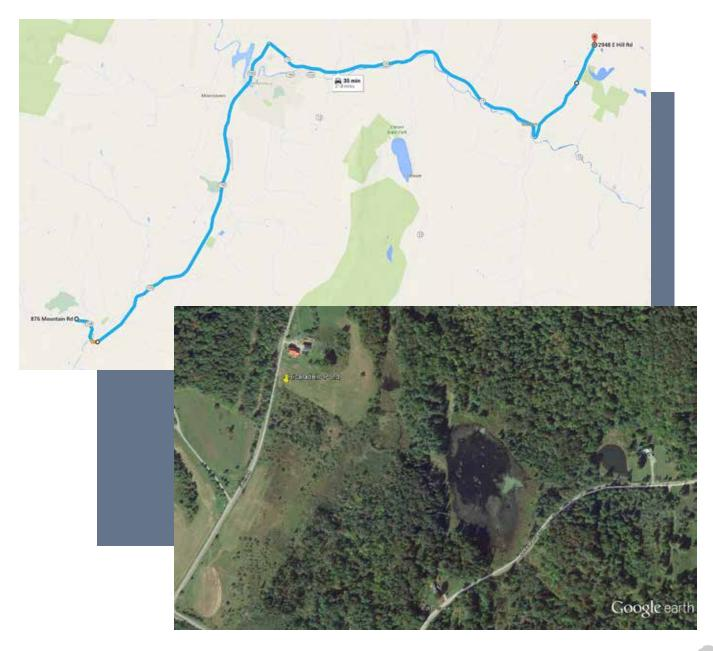


## **Ricciardello's Stickpond Training Site**

Gate GPS: 44°34'32.25"N / 72°25'28.83"W

2948 East Hill Road, Wolcott

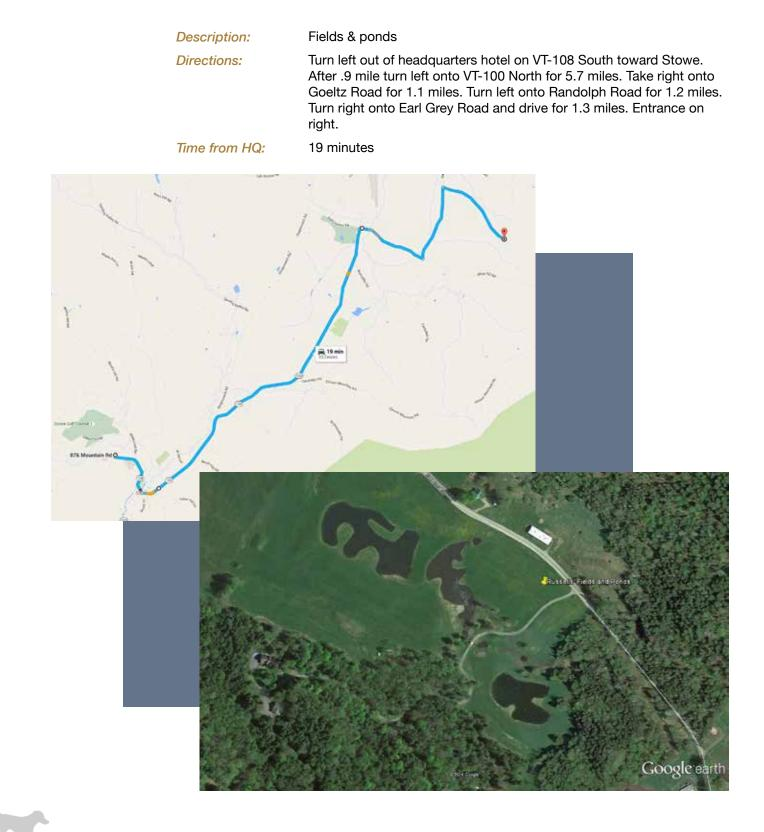
Description:Stick pondDirections:Turn left out of headquarters hotel on VT-108 South toward Stowe.<br/>After .9 mile turn left onto VT-100 North for 9.7 miles. At the traffic<br/>circle, take the 1<sup>st</sup> exit onto VT 15E for 8.3 miles. Turn left onto East<br/>Hill Road for 2.9 miles. The Field and Stickpond are on your right.<br/>To use the stick pond, use the canoe available on site.Time from HQ:35 minutes



### **Russell's Field & Ponds Training Site**

Gate GPS: 44°31'18.88"N/ 72°34'24.52"W

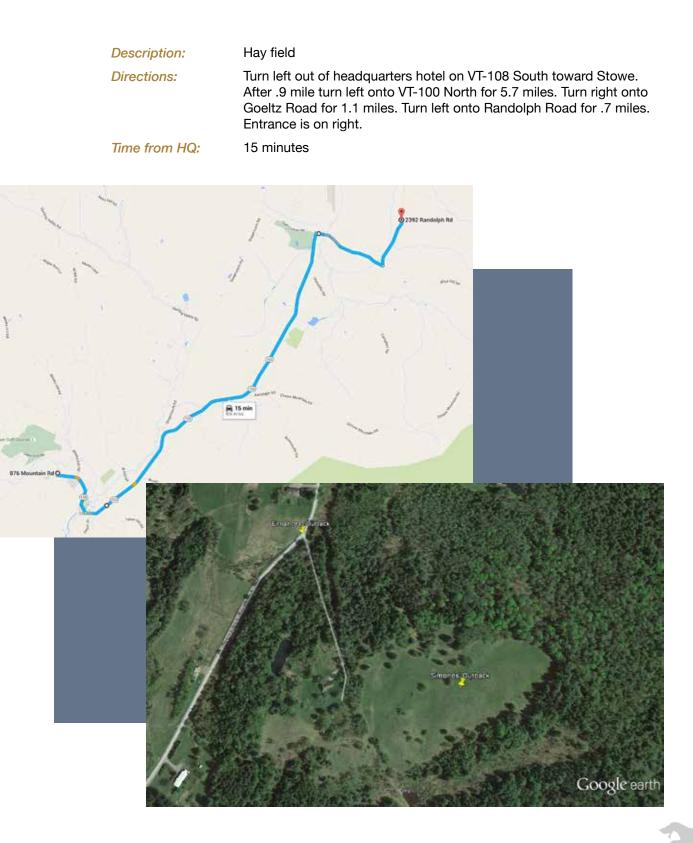
1326 Earl Grey Road, Morrisville



## Simonds' Outback Training Site

Gate GPS: 44°31'35.68"N/ 72°35'37.58"W

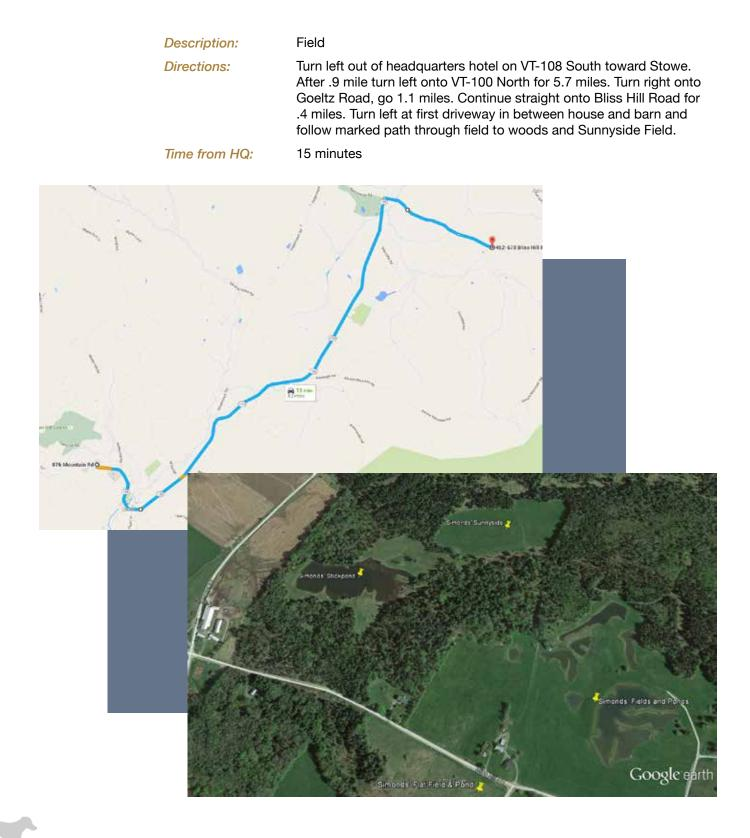
2392 Randolph Road, Morrisville



#### Simonds' Sunnyside Training Site

Gate GPS: 44°30'56.01"N/ 72°35'29.83"W

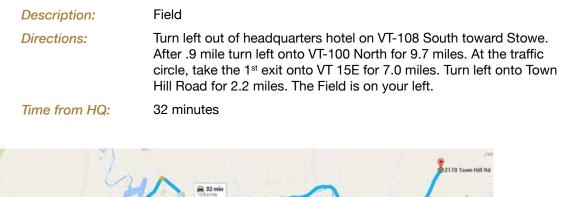
627 Bliss Hill Road, Morrisville

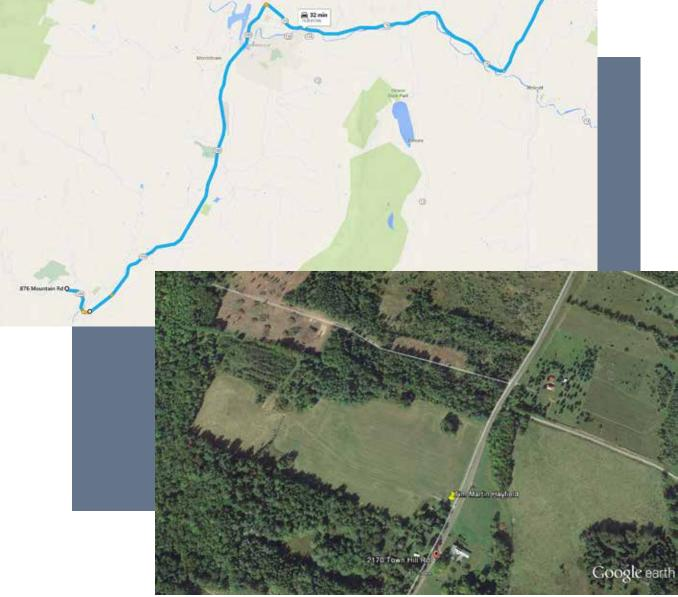


## **Tim Martin Hayfield Training Site**

Gate GPS: 44°34'49.04"N / 72°27'11.36"W

2170 Town Hill Road, Wolcott





# Vista Meadows / Miller Hayfield Training Site

Gate GPS: 44°30'32.05"N/ 72°37'29.39"W

Small Pond Road, Morrisville

Description:	Fields & pond
Directions:	Turn left out of headquarters hotel on VT-108 South toward Stowe. After .9 mile turn left onto VT-100 North for 4.6 miles. Turn left onto Small Pond Road.
	Follow signs to parking.
Time from HQ:	11 minutes

### **Under Orion Training Site**

GPS: 44°23'13.95"N/ 72°21'1.64"W

1009 Ducharme Rd, Marshfield

